Oregon State Parks and Recreation Commission

November 20, 2024

Agenda Item:	8i	Action
Public Comment Allowed:	Yes	
Topic:	Benson Paving Contract	
Presented by:	Rob Morris, Engineering Lead	

Background:

- Title: Benson State Recreation Area Repairs and Improvements
- Location: Benson State Recreation Area
- Description: Scope will include removal of existing asphalt, base repair, grading, compaction and repaying the parking lot. Work also includes improving accessibility access, improved traffic circulation, storm drainage improvements and landscape restoration.

Project Manager: John Seevers, Construction Project Manager

Project Number: 37397

Project Budget request: \$1,100,000

• Schedule:

Advertise	Bid Close	Contract Award	Contract Completion
February 2025	May 2025	March 2025	June 2025

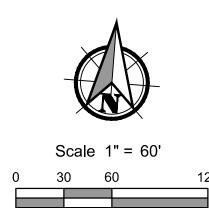
Prior Action by Commission: None

Action Requested: Approval to execute a paving contract not to exceed \$1,100,000.

Attachments: 8i Attachment A Draft Project Site Plan

Prepared by: John Seevers, Construction Project Manager

OREGON PARKS AND RECREATION DEPARTMENT BENSON STATE RECREATIONAL AREA REPAIRS AND IMPROVEMENTS



MULTNOMAH COUNTY

PLANS FOR THE CONSTRUCTION OF PATHS, PAVING, SIGNING AND STRIPING

90% REVIEW PLANS

PROPERTY DESCRIPTION

LATITUDE: N 45°34'36.58" S LONGITUDE: E 122°07'39.91" W

ZONING DISTRICT: GSPR

ATTENTION: OREGON LAW REQUIRES YOU TO FOLLOW

952-001-0001 THROUGH 952-001-0090. YOU MAY OBTAIN

CENTER. THOSE RULES ARE SET FORTH IN OAR

COPIES OF THE RULES BY CALLING THE CENTER.

UTILITY NOTIFICATION CENTER IS (503) 232-1987.

NOTE: THE TELEPHONE NUMBER FOR THE OREGON

RULES ADOPTED BY THE OREGON UTILITY NOTIFICATION

MAP AND TAXLOT ID: 042W01D000100,

ADDRESS: I-84, CASCADE LOCKS, OR 97014

042W01D000200, 042W01D000300

BENCHMARK

THE VERTICAL DATUM FOR THIS SURVEY IS NAVD88. SITE BENCHMARK: PBS CONTROL POINT#1 ELEVATION=42.41' N: 10,000.00'

E: 10,000.00'

THE VERTICAL BENCHMARK IS A 1-1/4" BRASS DISC IN ASPHALT INSCRIBED "PBS CONTROL" LOCATED APPROXIMATELY 19.9' EAST OF A STOP SIGN AND 16.1' NORTHEAST OF A GATE POST AS SHOWN HERON. *ELEVATION WAS TRANSFERRED FROM NGS CONTROL POINT ID RD0046 (ELEVATION=43.53') THROUGH DIFFERENTIAL LEVELS.

HORIZONTAL DATUM: ASSUMED.

DISTANCES SHOWN HEREON ARE GROUND DISTANCES.



UTILITY NOTIFICATION CENTER

COLOR CODES: RED

BLUE

GREEN

WHITE

PINK

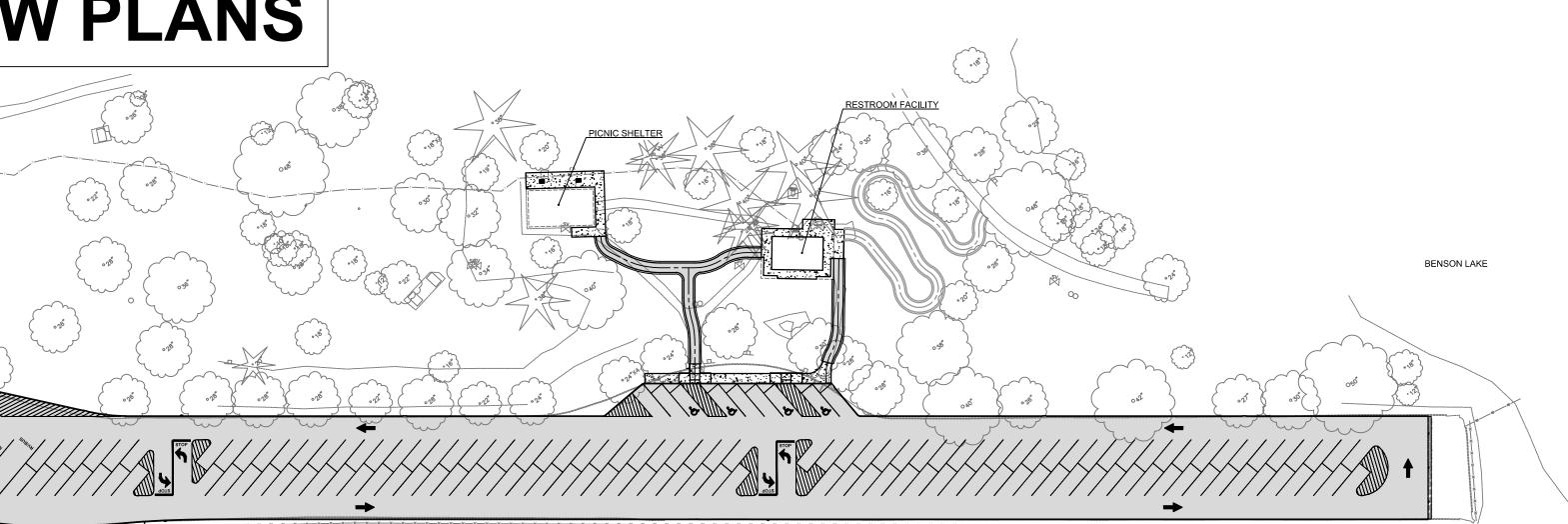
ELECTRICAL POWER LINES, CABLES, OR CONDUIT, AND LIGHTING CABLES GAS, OIL, STEAM, PETROLEUM, OR OTHER HAZARDOUS LIQUID OR GASEOUS MATERIALS. YELLOW ORANGE COMMUNICATIONS, CABLE TV, ALARM OR SIGNAL LINES, CABLES OR CONDUITS. WATER, IRRIGATION, AND SLURRY LINES. SEWERS, DRAINAGE FACILITIES OR OTHER DRAIN LINES. -PRE-MARKING OF THE OUTER LIMITS OF THE PROPOSED EXCAVATION OR MARKING THE

CENTERLINE AND WIDTH OF PROPOSED LINEAL INSTALLATIONS OF BURIED FACILITIES. TEMPORARY SURVEY MARKINGS PURPLE -SLURRY AND RECLAIMED

ENGINEER'S NOTE TO CONTRACTOR

THE EXISTENCE AND LOCATION OF ANY UNDERGROUND UTILITIES OR STRUCTURES SHOWN ON THESE PLANS WERE OBTAINED BY A SEARCH OF AVAILABLE RECORDS. TO THE BEST OF OUR KNOWLEDGE, THERE ARE NO EXISTING UTILITIES EXCEPT THOSE SHOWN ON THESE PLANS. THE CONTRACTOR IS REQUIRED TO TAKE DUE PRECAUTIONARY MEASURES TO PROTECT THE UTILITY LINES SHOWN ON THESE DRAWINGS. THE CONTRACTOR FURTHER ASSUMES ALL LIABILITY AND RESPONSIBILITY FOR THE UTILITY PIPES, CONDUITS OR STRUCTURES SHOWN OR NOT SHOWN ON THESE DRAWINGS.

THE CONTRACTOR AGREES THAT THEY SHALL ASSUME SOLE AND COMPLETE RESPONSIBILITY FOR THE JOB SITE CONDITIONS DURING THE COURSE OF CONSTRUCTION OF THIS PROJECT, INCLUDING SAFETY OF ALL PERSONS AND PROPERTY; THAT THIS SHALL APPLY CONTINUOUSLY AND NOT BE LIMITED TO NORMAL WORKING HOURS; AND THAT THE CONTRACTOR SHALL DEFEND, INDEMNIFY AND HOLD THE OWNER AND THE ENGINEER HARMLESS FROM ANY AND ALL LIABILITY, REAL OR ALLEGED, IN CONNECTION WITH THE PERFORMANCE OF WORK ON THIS PROJECT, EXCEPT FOR LIABILITY ARISING FROM THE SOLE NEGLIGENCE OF THE OWNER OR THE ENGINEER.



CONTRACTOR SHALL VERIFY ALL CONDITIONS AND DIMENSIONS AND SHALL REPORT ANY DISCREPANCIES TO THE ENGINEER PRIOR TO THE COMMENCEMENT OF WORK.

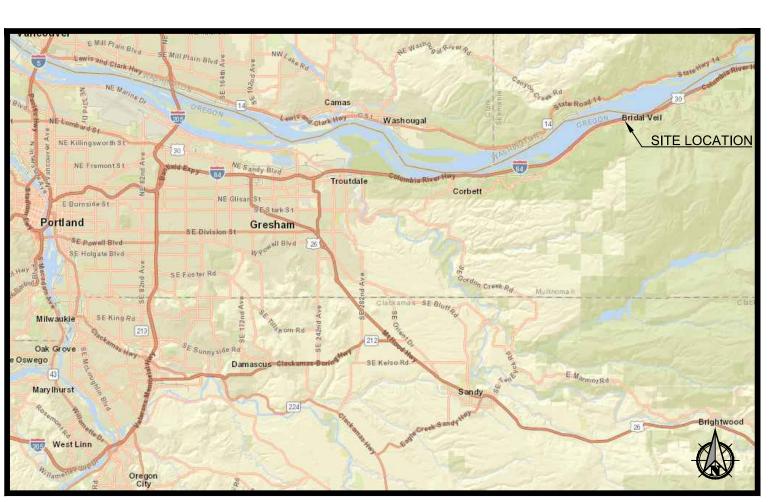
PROJECT CONTACTS

John Seevers Project Manager Oregon Parks and **Recreation Department** 725 Summer Street NE, Suite C Salem, Oregon 97301-1266 (503) 298-1868 John.Seevers@OPRD.oregon.gov

Sheet List Table			
Sheet Number	ID	Sheet Title	
1	C-001	COVER SHEET	
2	C-002	LEGEND, NOTES, AND ABBREVIATIONS	
3	C-101	SITE PLAN	
4	C-102	SITE PLAN	
5	C-103	SITE PLAN	
6	C-201	TYPICAL SECTIONS & SITE DETAILS	
7	C-202	GRADING DETAILS	
8	C-203	GRADING DETAILS	
9	C-204	GRADING DETAILS	
10	C-205	GRADING DETAILS	
11	C-206	LANDSCAPING DETAILS	
12	C-207	LANDSCAPE DETAILS AND NOTES	
13	C-301	SIGNING & PAVEMENT MARKING PLAN	
14	C-302	SIGNING & PAVEMENT MARKING PLAN	
15	C-303	SIGNING & PAVEMENT MARKING DETAILS	
16	C-304	SIGNING & PAVEMENT MARKING DETAILS	
17	EC-1.0	EROSION CONTROL COVER SHEET	
18	EC-2.0	PRE-CONSTRUCTION, CLEARING, AND DEMOLITION EROSION CONTROL PLAN	
19	EC-3.0	UTILITY AND GRADING EROSION CONTROL PLAN	
20	EC-4.0	FINAL STABILIZATION EROSION CONTROL PLAN	
21	EC-5.0	EROSION CONTROL DETAILS	

Ken Rehms, PE Civil Engineer


PBS // An Apex Company 4412 S Corbett Avenue Portland OR, 97239 (503) 417-7720 (503) 729-8880, mobile ken.rehms@pbsusa.com



VICINITY MAP NOT TO SCALE



Terry Goodman, PLS Land Surveyor PBS // An Apex Company 4412 S Corbett Avenue Portland OR, 97239 (503) 417-7596 (503) 928-9281, mobile terry.goodman@pbsusa.com



8i Attachment A

